

ASX Announcement

26th June 2018

Predictive Discovery
Limited is a gold
exploration company
with strong technical
capabilities focused on
its advanced gold
exploration projects in
West Africa.

ASX: PDI

Issued Capital: 236 million shares

Share Price: 2.1 cents

Market Capitalisation:

\$5.0 M

Directors

Phillip Jackson
Non-Exec Chairman

Paul Roberts

Managing Director

David Kelly
Non-Executive Director

Assays Confirm and Expand New Gold Discovery in Cote D'Ivoire

Predictive Discovery Limited (ASX: PDI) is pleased to announce that all fire assay re-analyses have been received from drilling of the **new Ferkessedougou North gold discovery**, part of the Toro Joint Venture in Cote D'Ivoire.

- Best assay intercepts include:
 - FNRC016: 25m at 3.06g/t Au from 64m, including 13m at 5.35g/t Au¹ (stopped in mineralisation, last 4m averaged 13.78g/t Au)
 - FNRC003: 14m at 1.20g/t Au from 25m,
 - o FNRC068: **9m at 1.47g/t Au** from 39m,
 - FNRC047: 2m at 5.44g/t Au from 45m,
 - o FNRC001: **13m at 0.97g/t Au** from 4m,
 - o FNRC001: 24m at 0.67g/t Au from 22m, and
 - o FNRC002: **28m at 0.67g/t Au** from 0m.
- ☐ Gold values from fire assays are generally higher than the bottle roll values (a reconnaissance analytical method²) reported on 29/5/18.
- □ **Broad gold mineralisation intercepts** on the first drill section confirmed.
- ☐ Gold intercepts in southern mineralised zone **over 1.4km of strike length**.

Mr Paul Roberts, Predictive's Managing Director said: "With these results, Ferkessedougou North is assuming increasing importance in our growing group of West African prospects with excellent drilling results (e.g. Bira and Bongou in Burkina Faso, and Nyangboue-Boundiali in Cote D'Ivoire).

This first drill program on Ferkessedougou North has just scratched the surface of the permit's gold mineralisation potential. We have only drill tested a very small proportion of the gold-in-soil geochemical anomaly, which is 17km long and several kilometres wide. Gold mineralisation is mostly associated with sheared granitic dykes; there are indications of many such dykes in the area but most of these have not even been even located accurately on the ground, let alone drilled. This is clearly a large scale target, potentially with numerous gold mineralised bodies. We look forward to more drilling after the rainy season ends."

¹ reported to the ASX on 29/5/18

² the bottle roll method is a reconnaissance analytical technique in which samples of crushed rock are placed in a plastic bottle with a weak cyanide solution and rotated on rollers, generally for 24 hours. The cyanide solution extracts the available gold. This is a partial extraction method as gold inside the rock particles which does not make contact with the cyanide will not report in the assay value.



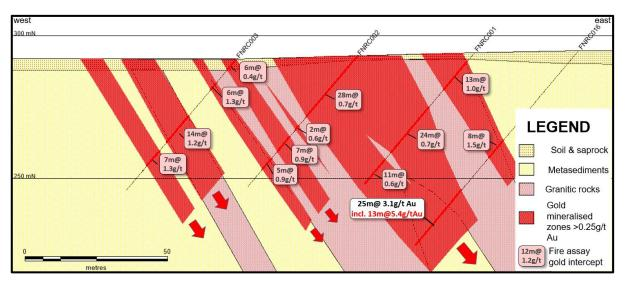


Figure 1: Cross-section showing fire assay gold drill results and geology, Ferkessedougou North Project (see Figure 5 for location).

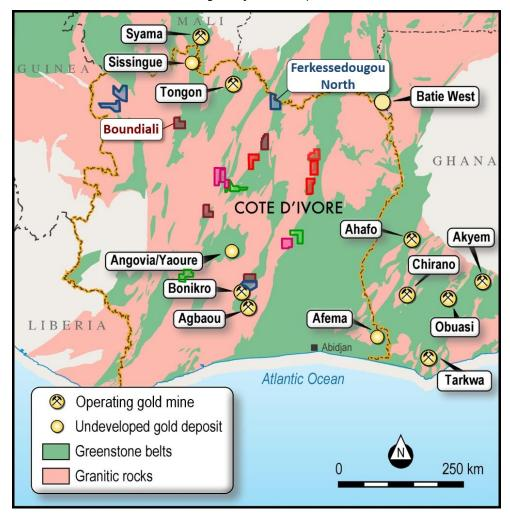


Figure 2: Locality map showing locality of Ferkessedougou North exploration permit along with other permits and permit applications in which Predictive has an interest in Cote D'Ivoire.



FERKESSEDOUGOU NORTH

Background

Predictive is in joint venture with Toro Gold Limited, a UK-based company, on seven granted permits and two permit applications in Cote D'Ivoire (Figure 2). The Toro Joint Venture operates through Predictive Discovery Limited's former subsidiary, Predictive Cote D'Ivoire SARL (Predictive CI) of which Predictive now holds 35%. Predictive is currently contributing 35% of ongoing Joint Venture expenditure.

The Ferkessedougou North permit is located in northern Cote D'Ivoire directly adjacent to Burkina Faso's southern border (Figure 2). It is subject to an agreement between Predictive CI and local Ivoirian company, Gold Ivoire Minerals SARL.

Several phases of soil sampling were carried out on the permit during 2016 and 2017 (ASX releases dated 1/2/17 and 28/4/17). Anomalous gold values (>20ppb Au) were found in numerous locations throughout the grid over a 17km strike length (Figure 3).

Geological mapping shows that foliation/shearing trends are NNE oriented. Trenching and drilling indicate that most of the mineralisation discovered to date is hosted by metasediments and granitic rocks. Dyke-like granitic bodies are an important host to gold mineralisation.

RC Drilling Program

A reconnaissance RC drilling program totalling 80 holes and 4,989m was carried out in February-March 2018. Most holes were drilled to 60m downhole depth at an angle of -50 degrees in an ESE to SE direction. The drilling program was carried by E-Global (Energold). Holes were drilled to their target depths unless wet samples were encountered in which case they were stopped early.

One metre samples were sent to ELAM in Yamoussoukro for 1kg bottle roll analysis¹. Most gold mineralised intercepts recorded by the bottle roll analyses were then sent to ALS at Loughrea in Ireland for check analysis by fire assay (a total gold extraction method).

Fire assay results from the complete 80-hole drill program are reported here. As noted in the first ASX release dated 29/5/18, the re-analyses by fire assay generally produced higher gold values than the original bottle roll results. The effect is variable, however. Some intercepts, including the high grade FNRC016 intersection (13m at 5.35g/t Au) were approximately double the value of the original bottle roll analysis. In other holes, little change was noted between the two methods.

Locations of the mineralised RC drill intercepts are provided in Figure 4. These maps demonstrate that the drilling was only able to test a small percentage of the gold anomalous area.

¹ the bottle roll method is a reconnaissance analytical technique in which samples of crushed rock are placed in a plastic bottle with a weak cyanide solution and rotated on rollers, generally for 24 hours. The cyanide solution extracts the available gold. This is a partial extraction method as gold inside the rock particles which does not make contact with the cyanide will not report in the assay value.



Additional details on drilling and assaying methods and drill results are reported in Table 1.

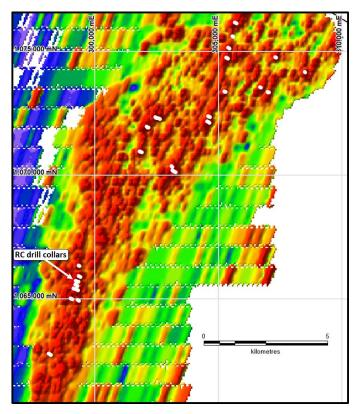


Figure 3: Location of RC drill holes on gridded gold-in-soil geochemical results, Ferkessedougou North permit – red high, blue low (soil geochemical results reported to the ASX on 1/2/17 and 28/4/17).

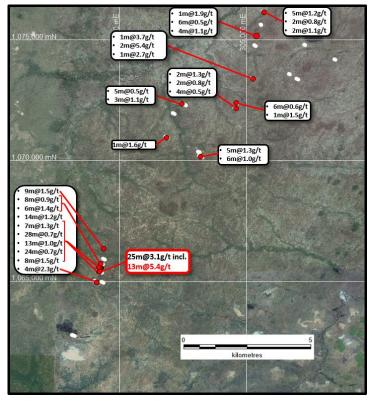


Figure 4: Ferkessedougou North RC drill hole locations and anomalous gold assay results superimposed on a satellite imagery background.



Geological Interpretation

Interpretation of recent aeromagnetic survey data (ASX release dated 29/5/18) integrated with geological mapping has produced a detailed geological interpretation (Figure 5) of the permit. This suggests that there are many granitic dykes through the area, most of which have not been tested by either trenching or drilling. While not all granitic dykes are anomalous in gold, this interpretation reinforces the potential to find much more gold mineralisation on the permit.

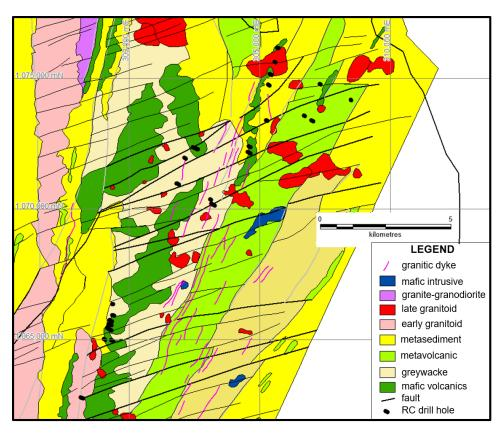


Figure 5: Geological interpretation of Ferkessedougou North permit derived from recent airborne aeromagnetic survey. Note interpreted granitic dykes (magenta colour) and drill hole locations (black dots).

Next Steps

Predictive and Toro Gold are currently discussing the follow-up work program at Ferkessedougou North, which is expected to include more trenching and geochemical sampling to firm up additional drill targets, followed by RC drilling and possibly supplemented by limited diamond drilling. Work will re-commence after the end of the current rainy season.



TABLE 1 – RC DRILL RESULTS – FERKESSEDOUGOU NORTH, COTE D'IVOIRE – TORO JV

							0.25g	/t Au cut	t-off	0.50g	/t Au cut		
Hole No.	UTM 30N Easting	UTM 30N Northing	RL (m)	Hole depth (m)	Hole dip (°)	Azimuth (°)	Depth from (m)	Interval (m)*	Au (g/t)	Depth from (m)	Interval (m)*	Au (g/t)	Comments
FNRC001	299282	1065536	294	60	-50	295	4	13	0.97	4	12	1.02	
FNRC001	299282	1065536	294	60	-50	295	22	24	0.67	26	5	1.22	
FNRC001	299282	1065536	294	60	-50	295				34	3	1.36	Stopped in gold mineralisation
FNRC001	299282	1065536	294	60	-50	295				39	2	0.68	iiiiiei aiisatioii
FNRC001	299282	1065536	294	60	-50	295				45	1	1.04	
FNRC001	299282	1065536	294	60	-50	295	49	11	0.60	52	8	0.67	
FNRC002	299245	1065554	293	60	-50	295	0	28	0.67	0	3	1.10	
FNRC002	299245	1065554	293	60	-50	295				6	3	1.83	
FNRC002	299245	1065554	293	60	-50	295				19	3	0.96	
FNRC002	299245	1065554	293	60	-50	295				26	2	1.22	
FNRC002	299245	1065554	293	60	-50	295	32	2	0.62				
FNRC002	299245	1065554	293	60	-50	295	37	7	0.92	37	7	0.92	
FNRC002	299245	1065554	293	60	-50	295	47	5	0.89	48	2	1.66	
FNRC003	299206	1065571	292	60	-50	295	0	6	0.37	0	2	0.55	
FNRC003	299206	1065571	292	60	-50	295	11	6	1.32	11	3	2.38	
FNRC003	299206	1065571	292	60	-50	295	25	14	1.20	27	11	1.40	
FNRC003	299206	1065571	292	60	-50	295	42	7	0.28				
FNRC004	299346	1065683	292	50	-50	295		no si	gnific	ant res	ults		
FNRC005	299276	1065717	290	60	-50	295	6	5	0.32				
FNRC005	299276	1065717	290	60	-50	295	20	10	0.72	24	1	1.07	
FNRC005	299276	1065717	290	60	-50	295				28	2	1.98	
FNRC006	299241	1065731	289	60	-50	295		no si	gnific	ant res	ults		
FNRC007	299139	1065428	294	60	-50	295	6	2	0.67	6	1	1.06	
FNRC008	299177	1065410	296	60	-50	295	39	4	0.33				
FNRC009	299212	1065394	297	60	-50	295	24	3	0.99	24	2	1.26	
FNRC009	299212	1065394	297	60	-50	295	38	7	0.94	38	7	0.94	



FNRC010	299252	1065376	298	60	-50	295	9	4	0.83	9	3	0.97	
FNRC010	299252	1065376	298	60	-50	295	54	1	1.23	54	1	1.23	
		1065362		60	-50	295	48	12	0.34				Bottle roll result (i.e. not re- analysed by fire assay method)
FNRC012	299324	1065339	300	60	-50	295		no si	gnific	ant res	ults		
FNRC013	299334	1064949	295	60	-50	295		no si	gnific	ant res	ults		
FNRC014	299300	1064967	295	60	-50	295		no si	gnific	ant res	ults		
FNRC015	299376	1064928	295	60	-50	295		no si	gnific	ant res	ults		
FNRC016	299318	1065527	295	89	-50	295	41	8	1.48	41	8	1.48	Stopped in gold mineralisation.
FNRC016	299318	1065527	295	89	-50	295	64	25	3.06	64	6	0.85	Includes 4m at 13.78 g/t Au at
FNRC016	299318	1065527	295	89	-50	295				76	13	5.35	end of hole.
FNRC017	303280	1070120	290	75	-50	295	no significant results						
FNRC018	303233	1070145	286	60	-50	295	no significant results						
FNRC019	303200	1070158	283	19	-50	295	2	5	1.25	2	5	1.25	
FNRC020	303206	1070160	283	60	-50	295	4	6	1.00	7	3	1.01	
FNRC021	303180	1070174	281	65	-50	295	no significant results						
FNRC022	303138	1070195	280	60	-50	295		no si	gnific	ant res	ults		
FNRC023	303147	1070338	280	65	-50	295		no si	gnific	ant res	ults		
FNRC024	303100	1070359	280	60	-50	295		no si	gnific	ant res	ults		
FNRC025	301806	1070971	280	60	-50	295		no si	gnific	ant res	ults		
FNRC026	301843	1070955	280	60	-50	295		no si	gnific	ant res	ults		
FNRC027	301876	1070939	280	60	-50	295	32	1	1.61	32	1	1.61	
FNRC028	301916	1070923	277	60	-50	295		no si	gnific	ant res	ults		
FNRC029	302104	1071958	260	60	-50	295		no si	gnific	ant res	ults		
FNRC030	302143	1071937	261	60	-50	295		no si	gnific	ant res	ults		
FNRC031	302176	1071922	263	60	-50	295		no si	gnific	ant res	ults		
FNRC032	302474	1072341	265	60	-50	295	9	5	0.50	10	2	0.65	
FNRC032	302474	1072341	265	60	-50	295	18	3	1.13	18	3	1.13	



Fine	İ	I I	1	l 1		1 1		1						•
FINECO35 302601 1072286 270 60 -50 295	FNRC033	302513	1072321	267	66	-50	295		no si	gnifico	ant res	ults		
FUNCO36 302636 1072271 271 60 -50 295	FNRC034	302549	1072310	270	60	-50	295		no significant results					
FINECO37 302437 1072355 263 60 -50 295	FNRC035	302601	1072286	270	60	-50	295		no si	gnifico	ant res	ults		
FINECO38 304536 1072175 276 60 -50 295 37 4 0.50 37 3 0.51 FINECO39 304575 1072155 278 60 -50 295 5 2 0.75 5 1 1.17 FINECO40 304617 1072139 278 60 -50 295 40 2 1.27 40 2 1.27 FINECO41 304647 1072132 275 100 -50 295	FNRC036	302636	1072271	271	60	-50	295		no si	gnifico	ant res	ults		
FURCO49 304575 1072155 278 60 -50 295 5 2 0.75 5 1 1.17 FURCO40 304617 1072139 278 60 -50 295 40 2 1.27 40 2 1.27 FURCO41 304647 1072123 275 100 -50 295	FNRC037	302437	1072355	263	60	-50	295		no si	gnifico	ant res	ults		
FURCO40 304617 1072139 278 60 -50 295 40 2 1.27 40 2 1.27 FURCO41 304647 1072123 275 100 -50 295	FNRC038	304536	1072175	276	60	-50	295	37	4	0.50	37	3	0.51	
FURCO40 304617 1072139 278 60 -50 295 40 2 1.27 40 2 1.27 FURCO41 304647 1072123 275 100 -50 295	FNRC039	304575	1072155	278	60	-50	295	5	2	0.75	5	1	1.17	
FURCO41 304647 1072123 275 100 -50 295														
FNRCO42 304576 1072390 271 60 -50 295	FINACU4U	304017	10/2159	2/0	00	-30	293	40	2	1.27	40	2	1.27	
FNRCO43 304616 1072367 272 60 -50 295 36 6 0.59 36 3 0.68 FNRCO44 304655 1072349 272 110 -50 295 88 1 1 1.54 88 1 1.54 FNRCO45 305229 1073395 270 60 -50 295	FNRC041	304647	1072123	275	100	-50	295	no significant results						
FNRCO44 304655 1072349 272 110 -50 295 88 1 1.54 88 1 1.54 FNRCO45 305229 1073395 270 60 -50 295	FNRC042	304576	1072390	271	60	-50	295		no si	gnifico	ant res	ults		
FNRCO45 305229 1073395 270 60 -50 295	FNRC043	304616	1072367	272	60	-50	295	36	6	0.59	36	3	0.68	
FNRCO46 305264 1073380 270 60 -50 295	FNRC044	304655	1072349	272	110	-50	295	88	1	1.54	88	1	1.54	
FNRCO47 305292 1073365 270 65 -50 295 28 1 3.74 28 1 3.74 FNRCO47 305292 1073365 270 65 -50 295 45 2 5.44 45 2 5.44 FNRCO47 305292 1073365 270 65 -50 295 52 1 2.66 52 1 2.66 FNRCO48 305322 1074755 260 60 -50 295 37 2 0.62 FNRCO48 305322 1074755 260 60 -50 295 76 4 0.27 FNRCO49 305348 1074741 260 82 -50 295 76 4 0.27 FNRCO50 305386 1074724 260 60 -50 295 FNRCO51 305425 1075145 270 60 -50 295 FNRCO51 305425 1075145 270 60 -50 295 45 6 0.52 46 2 0.97 FNRCO52 305451 1075131 270 80 -50 295 FNRCO53 305386 1075162 270 60 -50 295 FNRCO53 305386 1075162 270 60 -50 295 FNRCO54 305694 1076155 252 65 -50 295 FNRCO55 305732 1076143 252 71 -50 295 55 6 0.32 FNRCO55 305732 1076143 252 71 -50 295 66 5 1.16 66 1 2.00 FNRCO56 30560 1076174 251 60 -50 295 FNRCO57 305566 1075624 266 60 -50 295 FNRCO58 30599 1075608 267 63 -50 295 FNRCO58 30599 1075608 267 63 -50 295 FNRCO59 307294 1074779 260 60 -50 295 FNRCO59 307294 10747779 260 60 -50 295 FNRCO59 307294 1074779 260 6	FNRC045	305229	1073395	270	60	-50	295	no significant results						
FNRCO47 305292 1073365 270 65 -50 295 45 2 5.44 45 2 5.44 FNRCO47 305292 1073365 270 65 -50 295 52 1 2.66 52 1 2.66 FNRCO48 305322 1074755 260 60 -50 295 37 2 0.62	FNRC046	305264	1073380	270	60	-50	295	no significant results						
FNRCO47 305292 1073365 270 65 -50 295 52 1 2.66 52 1 2.66 FNRCO48 305322 1074755 260 60 -50 295 37 2 0.62 FNRCO48 305322 1074755 260 60 -50 295 no significant results FNRCO48 305322 1074755 260 60 -50 295 no significant results FNRCO49 305348 1074741 260 82 -50 295 76 4 0.27	FNRC047	305292	1073365	270	65	-50	295	28	1	3.74	28	1	3.74	
FNRCO48 305322 1074755 260 60 -50 295 37 2 0.62	FNRC047	305292	1073365	270	65	-50	295	45	2	5.44	45	2	5.44	
FNRCO49 305348 1074741 260 82 -50 295 76 4 0.27	FNRC047	305292	1073365	270	65	-50	295	52	1	2.66	52	1	2.66	
FNRCO50 305348 1074741 260 82 -50 295 76 4 0.27	FNRC048	305322	1074755	260	60	-50	295	37	2	0.62				
FNRCO50 305386 1074724 260 60 -50 295	FNRC048	305322	1074755	260	60	-50	295		no si	gnifico	ant res	ults	1	
FNRCO51 305425 1075145 270 60 -50 295 19 4 1.12 19 4 1.12 FNRCO51 305425 1075145 270 60 -50 295 45 6 0.52 46 2 0.97 FNRCO52 305451 1075131 270 80 -50 295 66 1 1.87 66 1 1.87 FNRCO53 305386 1075162 270 60 -50 295	FNRC049	305348	1074741	260	82	-50	295	76	4	0.27				
FNRCO51 305425 1075145 270 60 -50 295 45 6 0.52 46 2 0.97 FNRCO52 305451 1075131 270 80 -50 295 66 1 1.87 66 1 1.87 FNRCO53 305386 1075162 270 60 -50 295 no significant results FNRCO54 305694 1076155 252 65 -50 295 14 2 0.75 15 1 1.03 FNRCO55 305732 1076143 252 71 -50 295 55 6 0.32 Stopped in gold fNRCO55 305732 1076143 252 71 -50 295 66 5 1.16 66 1 2.00 mineralisation FNRCO56 305660 1076174 251 60 -50 295 0 2 1.13 0 1 1.95 FNRCO57 305566 1075624 266 60 -50 295 no significant results FNRCO58 305794 1074779 260 60 -50 295 no significant results FNRCO59 307294 1074779 260 60 -50 295 no significant results	FNRC050	305386	1074724	260	60	-50	295		no si	gnifico	ant res	ults		
FNRC052 305451 1075131 270 80 -50 295 66 1 1.87 66 1 1.87 FNRC053 305386 1075162 270 60 -50 295 no significant results FNRC054 305694 1076155 252 65 -50 295 14 2 0.75 15 1 1.03 FNRC055 305732 1076143 252 71 -50 295 55 6 0.32 Stopped in gold FNRC055 305732 1076143 252 71 -50 295 66 5 1.16 66 1 2.00 mineralisation FNRC056 305660 1076174 251 60 -50 295 0 2 1.13 0 1 1.95 FNRC057 305566 1075624 266 60 -50 295 no significant results FNRC058 30599 1075608 267 63 -50 295 no significant results FNRC059 307294 1074779 260 60 -50 295 no significant results	FNRC051	305425	1075145	270	60	-50	295	19	4	1.12	19	4	1.12	
FNRC053 305386 1075162 270 60 -50 295	FNRC051	305425	1075145	270	60	-50	295	45	6	0.52	46	2	0.97	
FNRC054 305694 1076155 252 65 -50 295 14 2 0.75 15 1 1.03 FNRC055 305732 1076143 252 71 -50 295 55 6 0.32 Stopped in gold FNRC055 305732 1076143 252 71 -50 295 66 5 1.16 66 1 2.00 mineralisation FNRC056 305660 1076174 251 60 -50 295 0 2 1.13 0 1 1.95 FNRC057 305566 1075624 266 60 -50 295 no significant results FNRC058 305599 1075608 267 63 -50 295 no significant results FNRC059 307294 1074779 260 60 -50 295 no significant results	FNRC052	305451	1075131	270	80	-50	295	66	1	1.87	66	1	1.87	
FNRC055 305732 1076143 252 71 -50 295 55 6 0.32 Stopped in gold mineralisation FNRC055 305732 1076143 252 71 -50 295 66 5 1.16 66 1 2.00 mineralisation FNRC056 305660 1076174 251 60 -50 295 0 2 1.13 0 1 1.95 FNRC057 305566 1075624 266 60 -50 295 no significant results FNRC058 305599 1075608 267 63 -50 295 no significant results FNRC059 307294 1074779 260 60 -50 295 no significant results	FNRC053	305386	1075162	270	60	-50	295		no si	gnifico	ant res	ults	ı	
FNRC055 305732 1076143 252 71 -50 295 66 5 1.16 66 1 2.00 mineralisation FNRC056 305660 1076174 251 60 -50 295 0 2 1.13 0 1 1.95 FNRC057 305566 1075624 266 60 -50 295 no significant results FNRC058 305599 1075608 267 63 -50 295 no significant results FNRC059 307294 1074779 260 60 -50 295 no significant results	FNRC054	305694	1076155	252	65	-50	295	14	2	0.75	15	1	1.03	
FNRC055 305732 1076143 252 71 -50 295 66 5 1.16 66 1 2.00 mineralisation FNRC056 305660 1076174 251 60 -50 295 0 2 1.13 0 1 1.95 FNRC057 305566 1075624 266 60 -50 295 no significant results FNRC058 305599 1075608 267 63 -50 295 no significant results FNRC059 307294 1074779 260 60 -50 295 no significant results	FNRC055	305732	1076143	252	71	-50	295	55	6	0.32				Stopped in gold
FNRC057 305566 1075624 266 60 -50 295 no significant results FNRC058 305599 1075608 267 63 -50 295 no significant results FNRC059 307294 1074779 260 60 -50 295 no significant results	FNRC055	305732	1076143	252	71	-50	295	66	5	1.16	66	1		
FNRC058 305599 1075608 267 63 -50 295 no significant results FNRC059 307294 1074779 260 60 -50 295 no significant results	FNRC056	305660	1076174	251	60	-50	295	0	2	1.13	0	1	1.95	
FNRC059 307294 1074779 260 60 -50 295 no significant results	FNRC057	305566	1075624	266	60	-50	295		no si	gnifico	ant res	ults	•	
	FNRC058	305599	1075608	267	63	-50	295		no si	gnifico	ant res	ults		
FNRC060 307330 1074762 260 60 -50 295 <i>no significant results</i>	FNRC059	307294	1074779	260	60	-50	295		no si	gnifico	ant res	ults		
	FNRC060	307330	1074762	260	60	-50	295		no si	gnifico	ant res	ults		



_							_						-
FNRC061	308481	1074170	255	60	-50	295	no significant results						
FNRC062	308517	1074153	256	60	-50	295		no significant results					
FNRC063	306979	1073377	280	60	-50	295		no si	gnifico	ant res	ults		
FNRC064	307015	1073361	280	60	-50	295		no si	gnifico	ant res	ults		
FNRC065	307052	1073344	280	60	-50	295		no si	gnifico	ant res	ults		
FNRC066	306686	1073568	274	60	-50	295		no si	gnifico	ant res	ults		
FNRC067	306724	1073549	276	60	-50	295		no significant results					
FNRC068	299350	1066351	289	65	-50	295	39	9	1.47	44	4	2.86	
FNRC069	299385	1066336	290	60	-50	295	no significant results						
FNRC070	299312	1065699	291	74	-50	295	19	1	2.74	19	1	2.74	
FNRC070	299312	1065699	291	74	-50	295	51	8	0.92	52	7	1.00	
FNRC070	299312	1065699	291	74	-50	295	68	6	1.43	69	5	1.65	Stopped in gold mineralisation
FNRC071	200254	400=000	200	CO		295	_						
	299354	1065929	290	60	-50	295	9	4	0.36				
FNRC072			290	65	-50 -50	295	9	-		ant res	ults		
	299390	1065909					9	no si	gnifico	ant res			
	299390 299429	1065909 1065890	290	65	-50	295	9	no si	gnifico gnifico		ults		
FNRC073	299390 299429 299014	1065909 1065890 1065019	290 290	65 60	-50 -50	295 295	9	no si no si no si	gnifico gnifico gnifico	ant res	ults ults		
FNRC073 FNRC074 FNRC075	299390 299429 299014 299051	1065909 1065890 1065019 1065001	290 290 289	65 60 60	-50 -50 -50	295 295 295	22	no si no si no si	gnifico gnifico gnifico	ant res	ults ults	2.34	
FNRC073 FNRC074 FNRC075 FNRC076	299390 299429 299014 299051 299089	1065909 1065890 1065019 1065001 1064980	290 290 289 290 290	65 60 60	-50 -50 -50 -50	295 295 295 295		no si no si no si no si	gnifico gnifico gnifico gnifico 2.34	ant resi ant resi ant resi	ults ults ults 4	2.34	
FNRC073 FNRC074 FNRC075 FNRC076 FNRC077	299390 299429 299014 299051 299089 298130	1065909 1065890 1065019 1065001 1064980 1062776	290 290 289 290 290	65 60 60 60	-50 -50 -50 -50 -50	295 295 295 295 295		no si no si no si no si 4 no si	gnifico gnifico gnifico gnifico 2.34 gnifico	ant resi ant resi ant resi 22	ults ults ults ults 4 ults	2.34	
FNRC073 FNRC074 FNRC075 FNRC076 FNRC077	299390 299429 299014 299051 299089 298130 298164	1065909 1065890 1065019 1065001 1064980 1062776	290 290 289 290 290 289 290	65 60 60 60 60	-50 -50 -50 -50 -50	295 295 295 295 295 295		no si no si no si no si 4 no si no si	gnifico gnifico gnifico gnifico 2.34 gnifico gnifico	ant resi ant resi ant resi 22 ant resi	ults ults ults ults ults ults ults	2.34	
FNRC073 FNRC074 FNRC075 FNRC076 FNRC077 FNRC078	299390 299429 299014 299051 299089 298130 298164 298190	1065909 1065890 1065019 1065001 1064980 1062776 1062760	290 290 289 290 290 289 290	65 60 60 60 60 60	-50 -50 -50 -50 -50 -50	295 295 295 295 295 295 295		no si no si no si no si 4 no si no si	gnifico gnifico gnifico gnifico 2.34 gnifico gnifico	ant resi	ults ults ults ults ults ults ults	2.34	

^{*} true widths are not estimated because there is insufficient geological information available to interpret the orientation of the gold intercepts in three dimensions.

	Section 1: Sampling Techniques and Data							
Criteria	JORC Code Explanation	Com ment ary						
Sampling Technique	Nature and quality of sampling (eg cut channels, random chips, or specific specialised industry standard measurement tools appropriate to the minerals under investigation, such as downhole gamma sondes, or handheld XRF instruments, etc). These examples should not be taken as limiting the broad meaning of sampling Include reference to measures taken to ensure sample representivity and the appropriate calibration of any measurement tools or systems used. Aspects of the determination of mineralisation	All of the sampling described in Table 1 refers to RC drill holes. A representative subsample of the RC drill chips was obtained using an on-rig riffle splitter. A second reference sample was obtained using a spear. The assayed drill samples are judged to be representative of the rock being drilled because representative sub-sampling of the RC drill samples was achieved.						



I-		
	that are Material to the Public Report.	
	In cases where 'industry standard' work has been done this would be relatively simple (eg 'reverse circulation drilling was used to obtain 1 m samples from which 3 kg was pulverised to produce a 30 g charge for fire assay'). In other cases more explanation may be required, such as where there is coarse gold that has inherent sampling problems. Unusual commodities or mineralisation types (eg submarine nodules) may warrant disclosure of detailed information.	
Drilling	Drill type (eg core, reverse circulation, open- hole hammer, rotary air blast, auger, Bangka, sonic, etc) and details (eg core diameter, triple or standard tube, depth of diamond tails, face- sampling bit or other type, whether core is oriented and if so, by what method, etc).	The drilling was largely carried out by reverse circulation with a face sampling hammer. The holes were collared using a blade bit.
Drill Sample Recovery	Method of recording and assessing core and chip sample recoveries and results assessed. Measures taken to maximise sample recovery and ensure representative nature of the samples. Whether a relationship exists between sample recovery and grade and whether sample bias may have occurred due to preferential loss/gain of fine/coarse material.	RC recovery was assessed by weighing the sample bags and calculating recoveries using an estimate of rock density. The Toro site geologists report that recoveries are consistently good.
Logging	Whether core and chip samples have been geologically and geotechnical logged to a level of detail to support appropriate Mineral Resource estimation, mining studies and metallurgical studies. Whether logging is qualitative or quantitative in nature. Core (or costean/Trench, channel, etc) photography. The total length and percentage of the relevant intersections logged.	Logging of RC holes records lithology, mineralogy, mineralisation, alteration, structure, weathering and other features of the samples. Logging of sulphide mineralization and veining is quantitative. All holes were logged in full. No judgement has yet been made by independent qualified consultants on whether the geological and geotechnical logging has been sufficient to support Mineral Resource estimation, mining and metallurgical studies.
Sub-Sampling Technique and Sample Preparation	If core, whether cut or sawn and whether quarter, half or all core taken. If non-core, whether riffled, tube sampled, rotary split, etc and whether sampled wet or dry. For all sample types, the nature, quality and appropriateness of the sample preparation technique. Quality control procedures adopted for all sub-sampling stages to maximise representivity of samples.	The RC samples submitted for assay were all sub-sampled by an on-rig 3-tier/multi stage riffle splitter (producing a 1/8 th split). The sampled material is considered to be representative of the samples as a whole.



	Measures taken to ensure that the sampling is representative of the in situ material collected, including for instance results for field duplicate/second-half sampling. Whether sample sizes are appropriate to the grain size of the material being sampled.	
Quality of Assay Data and Laboratory Tests	The nature, quality and appropriateness of the assaying and laboratory procedures used and whether the technique is considered partial or total. For geophysical tools, spectrometers, handheld XRF instruments, etc, the parameters used in determining the analysis including instrument make and model, reading times, calibrations factors applied and their derivation, etc.	Apart from the FNRC011 result (noted in Table 1), all samples reported in this release are re-analyses of bottle roll analyses using a 50g fire assay method at the ALS laboratory in Loughrea in Ireland. At the lab, regular assay repeats, lab standards, checks and blanks were inserted and analysed. Unlabelled standards (Certified Reference Materials), blanks and duplicate samples were also inserted by Toro personnel on site at Ferkessedougou North.
	Nature of quality control procedures adopted (eg standards, blanks, duplicates, external laboratory checks) and whether acceptable levels of accuracy (ie lack of bias) and precision have been established. The verification of significant	
Verification of Sampling and Assaying	intersections by either independent or alternative company personnel. The use of twinned holes The verification of significant intersections by either independent or alternative company personnel. Discuss any adjustment to assay data	No holes have been twinned. Field data collection was undertaken by Toro Gold geologists and supervised by Toro Gold management.
Location of Data points	Accuracy and quality of surveys used to locate drill holes (collar and down- hole surveys), trenches, mine workings and other locations used in Mineral Resource estimation. Specification of the grid system used Quality and adequacy of topographic	Collar positions were located using a hand held GPS with a location error of +/-3m. Collar coordinates listed in the table are for the WGS84 datum, Zone 30 North.
Data Spacing and Distribution	Data spacing for reporting of Exploration Results Whether the data spacing and distribution is sufficient to establish the degree of geological and grade continuity appropriate for the Mineral Resource and Ore Reserve estimation procedure(s) and classifications applied. Whether sample compositing has been applied	The program reported here represents an initial reconnaissance test of small portions of the Ferkessedougou North soil geochemical anomaly. Holes reported here were therefore drilled on mostly widely spaced lines with the narrowest line spacing being 160m with hole collars approximately 40m apart. No judgement has yet been made by an independent qualified consultant on whether the drill density is sufficient to calculate a Mineral Resource. The samples were not composited.



Orientation of Data in Relation to Geological Structure	Whether the orientation of sampling achieves unbiased sampling of possible structures and the extent to which this is known, considering the deposit type. If the relationship between the drilling orientation and the orientation of key mineralised structures is considered to have introduced a sampling bias, this should be assessed and reported if material.	All drill holes reported here were drilled approximately at right angles to the anticipated strike of the target mineralisation and enclosing host rocks (Figure 5).
Sample Security	The measures taken to ensure sample security	The drill samples are currently stored securely at Toro Gold's compound in the town of Yamoussoukro.
Audits or Reviews	The results of any audits or reviews of sampling techniques and data	No audits or reviews of sampling techniques and data have been carried out given the reconnaissance nature of this drill program.
Sc	ection 2 Reporting	of Exploration Results
Mineral Tenement and Land Tenure Status	Type, reference name/number, location and ownership including agreements or material issues with third parties such as joint ventures, partnerships, overriding royalties, native title interests, historical sites, wilderness or national park and environmental settings.	The Ferkessedougou North exploration permit was granted to GIV Minerals SARL in 2015. Predictive Discovery Cote D'Ivoire SARL may earn a 51% interest by spending US\$1 million and 85% by completing a DFS. Predictive Discovery Limited holds 35% of Predictive Discovery Cote D'Ivoire SARL.
	The security of the tenure held at the time of reporting along with any known impediments to obtaining a licence to operate in the area.	
Exploration Done by Other Parties	Acknowledgment and appraisal of exploration by other parties.	Information about previous exploration work has not been found.
Geology	Deposit type, geological setting and style of mineralisation.	The geology of the Ferkessedougou North permit consists of foliated metasediments, granite, granodiorite and lesser amounts of probable mafic volcanics and mafic intrusives.
Drill Hole Information	A summary of all information material to the understanding of the exploration results including a tabulation of the following information for all Material drill holes: • easting and northing of the drill hole collar • elevation or RL (Reduced Level – elevation above sea level in metres) of the drill hole collar • dip and azimuth of the hole • down hole length and interception depth • hole length • lif the exclusion of this information is justified on the basis that the information is not Material and this exclusion does not detract from the understanding of the report, the Competent Person should clearly explain why this is the case.	All of the required data is provided in Table 1 (above).



	Γ	
Data Aggregation Methods	In reporting Exploration Results, weighting averaging techniques, maximum and/or minimum grade truncations (eg cutting of high grades) and cut-off grades are usually Material and should be stated. Where aggregate intercepts incorporate short lengths of high grade results and longer lengths of low grade results, the procedure used for such aggregation should be stated and some typical examples of such aggregations should be shown in detail. The assumptions used for any reporting of metal equivalent values should be clearly stated.	All RC samples were collected and assayed in 1m intervals. No top cuts have been applied to the drill results. Up to 3m (down-hole) of internal waste is included. Mineralised intervals are reported on a weighted average basis.
Relationship Between Mineralisation	These relationships are particularly important in the reporting of Exploration Results	True widths have not been estimated as the geological controls on mineralisation in these initial drill holes into the prospect are not yet well understood.
Widths and Intercept Lengths	If the geometry of the mineralisation with respect to the drill hole angle is known, its nature should be reported. If it is not known and only the down hole lengths are reported, there should be a clear statement to this effect (eg 'down hole length, true width not known').	The holes were drilled from east to west to test a steeply east dipping, north-north-east striking foliation in trench exposures and rock outcrops seen in the area. True widths are not yet known so only down-hole intercepts are reported.
Diagrams	Appropriate maps and sections (with scales) and tabulations of intercepts should be included for any significant discovery being reported These should include, but not be limited to a plan view of drill hole collar locations and appropriate sectional views.	Appropriate plans showing the location of the drill holes are included in the text of this document.
Balanced Reporting	Where comprehensive reporting of all Exploration Results is not practicable, representative reporting of both low and high grades and/or widths should be practiced to avoid misleading reporting of Exploration Results.	All intercepts containing grades above 0.25g/t Au and at least 1g/t x m with a maximum thickness of internal waste of 3m are reported in this release.
Other Substantive Exploration Data	Other exploration data, if meaningful and material, should be reported including (but not limited to): geological observations; geophysical survey results; geochemical survey results; bulk samples – size and method of treatment; metallurgical test results; bulk density, groundwater, geotechnical and rock characteristics; potential deleterious or contaminating substances.	All relevant exploration data is either reported in this release or has been reported previously and is referred to in the release.
Further Work	The nature and scale of planned further work (eg tests for lateral extensions or large scale step out drilling.	Results from the remaining holes and check fire assay program are awaited. The next drill program will be planned after all results have been received.



Diagrams clearly highlighting the areas of possible extensions, including the main geological interpretations and future drilling areas, provided this information is not commercially sensitive.

Predictive Discovery Limited (PDI) was established in late 2007 and listed on the ASX in December 2010. The Company is focused on exploration for gold in West Africa. The Company operates in Burkina Faso, West Africa where it has assembled a substantial regional ground position covering 949km² and has been exploring for large, open-pittable gold deposits. Exploration in eastern Burkina Faso has yielded a large portfolio of exciting gold prospects, including the high grade Bongou gold deposit on which a resource estimate was calculated in September 2014. PDI also has interests in a large portfolio of permits and permit applications in Côte D'Ivoire covering a total area of 6,000 km² and exploration authorisations in Mali covering 250km².

Competent Persons Statement

The exploration results reported herein, insofar as they relate to mineralisation are based on information compiled by Mr Paul Roberts (Fellow of the Australian Institute of Geoscientists). Mr Roberts is a full time employee of the company and has sufficient experience relevant to the style of mineralisation and type of deposits being considered to qualify as a Competent Person as defined by the 2012 Edition of the Australasian Code for Reporting of Exploration Results, Mineral Resources and Ore Reserves. Mr Roberts consents to the inclusion in the report of the matters based on his information in the form and context in which it appears.

For further details please contact:

Paul Roberts
Managing Director
Tel: +61 402 857 249

Email:

paul.roberts@predictivediscovery.com

Bruce Waddell Company Secretary Tel: +61 8 6143 1840

Email:

rmoore@auroraminerals.com